



#### SEAWatcher – Introduction

INFO/RAC and the Department of Life Sciences of the University of Trieste undertake to implement the application that will be integrated in the InfoMAP system to collect mainly the geographical data on "MARINE LITTER" (IMAP Indicator EO10 and Descriptor 10 of the Marine Strategy Framework Directive) through the development of a multilingual APP (English, French, Arabic and Italian) for the collection of georeferenced information













- 1. Create an open-source application that allows INFO/RAC to link in the next future also other topic or IMAP indicators;
- Providing a mobile app extensible, where the user can select a topic and enter in a specific form to acquire and send information to UNEP/MAP;
- 3. Enforce the visibility of UNEP/MAP and the message of "Communication as One";
- Interlink the activities in the Barcelona Convention framework;
- 5. Enlarge participation to citizens and stakeholders











A management system of the objects/bodies of the notifications, which will allow not only to organise the data of the objects but also to manage the reports, namely:

- to receive the reports sent by the users' devices
- to organise them by body/object
- to organise them by activity or signalling campaign
- to allow the verification and validation to a panel of selected experts











A web/APP and web/USER communication system that allows:

- to receive information from the network (news, general info, data from other RAC sites, data on species and active campaigns, etc.)
- to send communications on the status of the reports from the management software to users both via the APP and via e-mail











An APP for iOS or Android mobile operating systems with the following functions:

- Registration
- Sending BASE reporting (with few fields, ideally 3-4)
- Send PRO reporting (max 15 additional fields with respect to the BASE reporting)
- Delayed sending of the report (due to lack of signal or user will)
- Information Section from INFO/RAC
- Descriptive section of the project



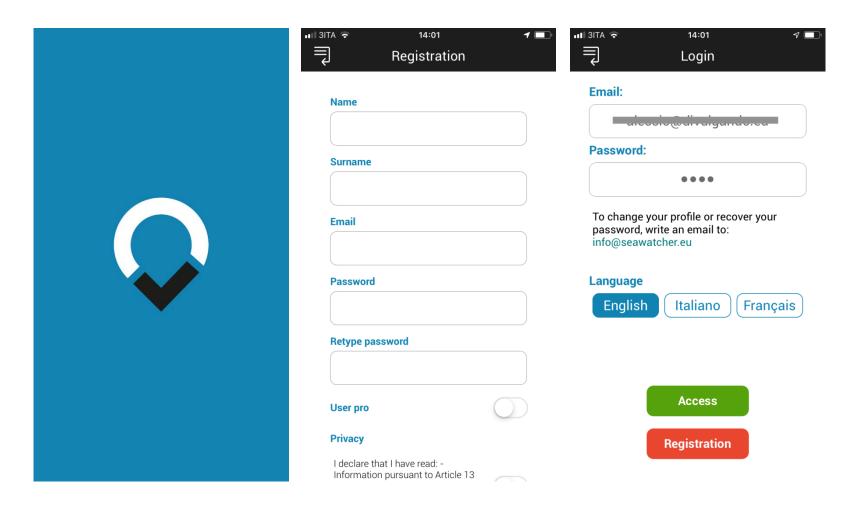








# SEAWatcher - Registration and login













# SEAWatcher – Choose your campaign



#### **Send observation**

My observations

Active campaign Invasive species

Campaigns list

Profile

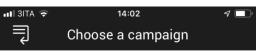
Registration

the Project

Credits

Logout alessio pro





Activate the category you want to report. From the main menu you will be able to view the in-depth tab of each individual item (Active Campaign) and send your sighting alerts







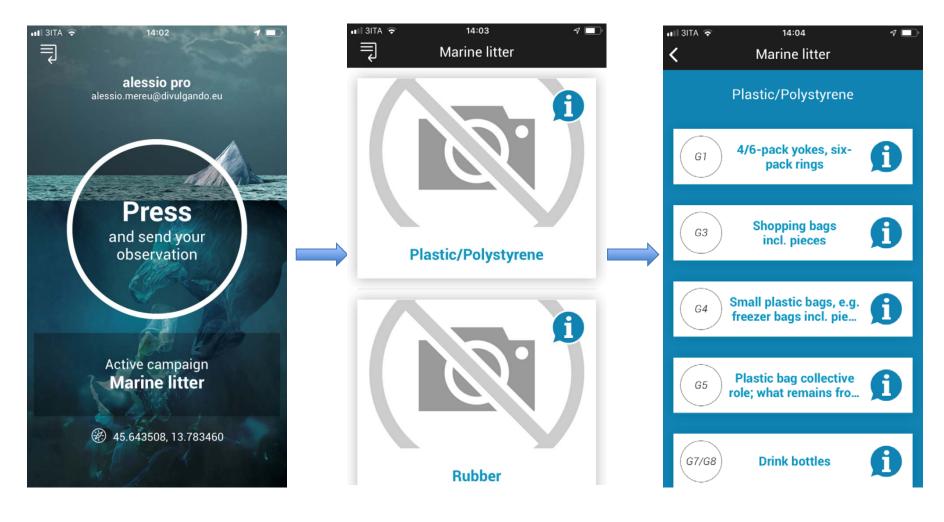








# SEAWatcher – Start your observations



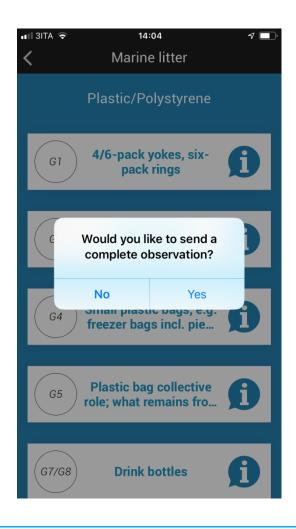








# SEAWatcher – Complete your observation





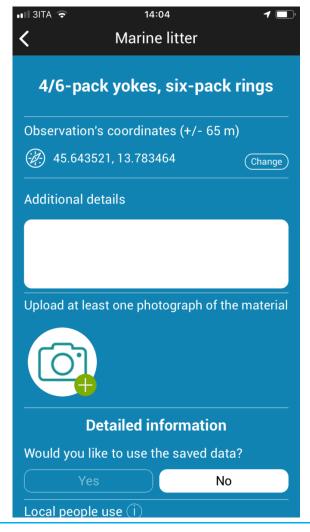


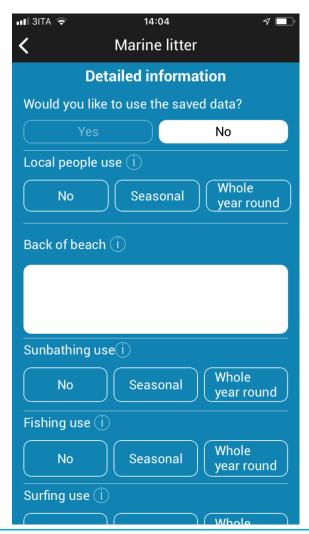






### SEAWatcher - Detailed information







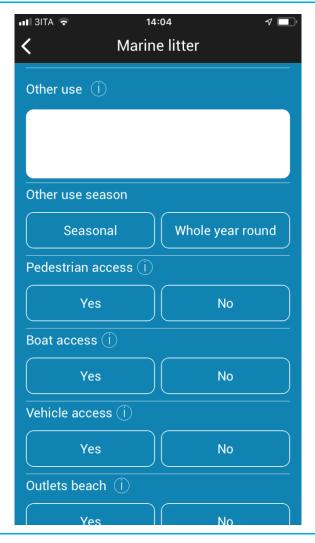








## SEAWatcher - Detailed information



∎II 3ITA 🤝	14:	45 <b>1</b>
Marine litter		
Season	al	Whole year round
Pedestrian access (i)		
Yes		No
Boat access (1)		
Yes		No
Vehicle access (i)		
Yes		No
Outlets beach (i)		
Yes		No
Outlets distance (i)		
45.56		
Send observation		



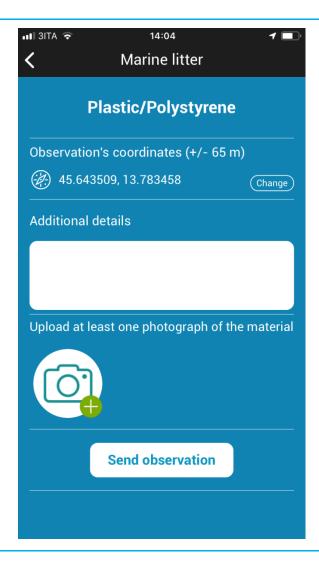








## SEAWatcher – Basic observation





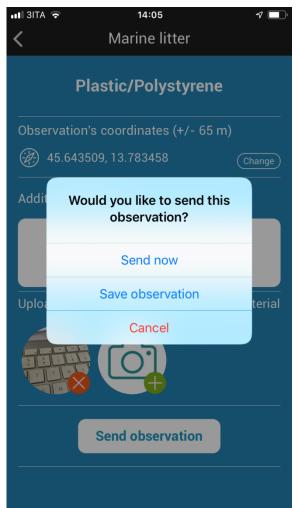


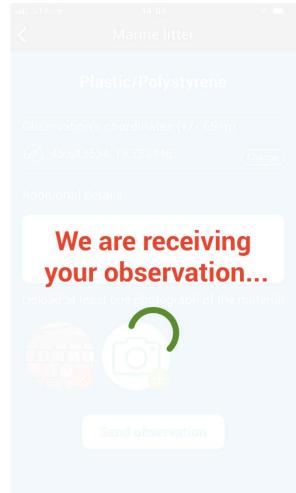


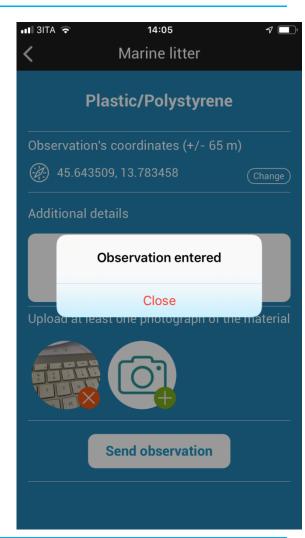




## SEAWatcher - Send observation









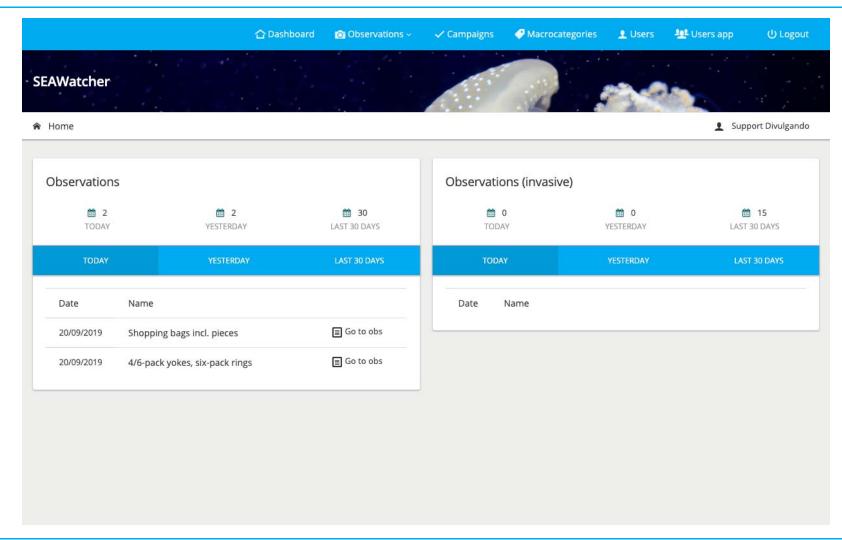








# SEAWatcher – Backend system





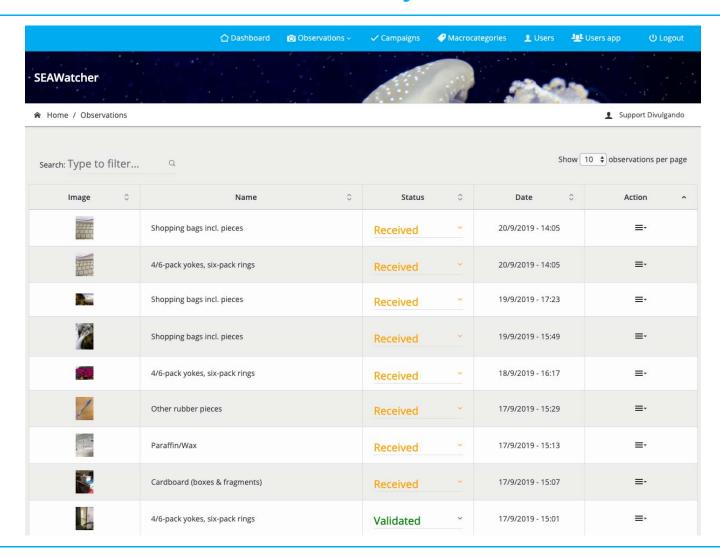








# SEAWatcher – Backend system













# SEAWatcher – Video tutorial

